# BILL S-24: THE KANESATAKE INTERIM LAND BASE GOVERNANCE ACT

Mary C. Hurley Law and Government Division

5 April 2001 Revised 8 June 2001



Library of Parliament Bibliothèque du Parlement Parliamentary Research Branch

#### LIBRARY OF PARLIAMENT BIBLIOTHÈQUE DU PARLEMENT

# **LEGISLATIVE HISTORY OF BILL S-24**

# **HOUSE OF COMMONS**

**SENATE** 

Bill Stage	Date
First Reading:	17 May 2001
Second Reading:	18 May 2001
Committee Report:	29 May 2001
Report Stage:	1 June 2001
Third Reading:	1 June 2001

Bill Stage	Date
First Reading:	27 March 2001
Second Reading:	5 April 2001
Committee Report:	10 May 2001
Report Stage:	
Third Reading:	15 May 2001

Royal Assent: 14 June 2001

Statutes of Canada 2001, c.8

N.B. Any substantive changes in this Legislative Summary which have been made since the preceding issue are indicated in **bold print.** 

Legislative history by Peter Niemczak

CE DOCUMENT EST AUSSI PUBLIÉ EN FRANÇAIS

# TABLE OF CONTENTS

	Page
BACKGROUND	1
A. 1717 to 1945: Pattern of Conflict Emerges	2
B. 1945 to 1990: Federal Involvement Without Resolution	2
C. 1990 to Present: Post-Crisis Developments	3
1. Parliamentary Report	3
2. Governmental Interventions	4
3. The Agreement.	5
DESCRIPTION AND ANALYSIS	7
A. Purpose	7
B. Kanesatake Mohawk Lands	8
C. Governance	9
Kanesatake Mohawk Laws	9
2. Relationship of Laws	10
3. Conditions on Exercise of Jurisdiction	11
a. Land Governance Code	11
b. Doncaster Reserve No. 17	11
c. Harmonization of Laws	12
4. Environmental Protection	13
5. Law Enforcement	14
D. Other	14
COMMENTARY	15
Appendix 1 – Fact Sheet on Kanesatake Appendix 2 – Map of Kanesatake Land Base in 1990 Appendix 3 – Land Governance Agreement	



# LIBRARY OF PARLIAMENT BIBLIOTHÈQUE DU PARLEMENT

# BILL S-24: THE KANESATAKE INTERIM LAND BASE GOVERNANCE $\operatorname{ACT}^*$

Bill S-24, the Kanesatake Interim Land Base Governance Act, was introduced in the Senate of Canada on 27 March 2001. The legislation ratifies the *Agreement with Respect to Kanesatake Governance of the Interim Land Base* between the federal government and the Mohawks of Kanesatake<sup>(1)</sup> that was concluded on 21 June 2000 and signed on 21 December 2000. Bill S-24 was adopted without amendments by the Senate and the House of Commons on 15 May and 1 June 2001 respectively.<sup>(2)</sup>

# BACKGROUND<sup>(3)</sup>

The Kanesatake Mohawk community<sup>(4)</sup> located west of Montreal, at Oka, Quebec, came to national prominence during what has become known as the "Oka Crisis" of the summer of 1990. Many considered that conflict an acute manifestation of long-standing land claim grievances involving that community.<sup>(5)</sup> A summary overview of the relevant history will serve to provide context for Bill S-24.

<sup>\*</sup> Notice: For clarity of exposition, the legislative proposals set out in the Bill described in this Legislative Summary are stated as if they had already been adopted or were in force. It is important to note, however, that bills may be amended during their consideration by the House of Commons and Senate, and have no force or effect unless and until they are passed by both Houses of Parliament, receive Royal Assent and come into force.

<sup>(1)</sup> This paper uses the spelling of the Agreement and the bill; Kanehsatake or Kanehsatà:ke are also in use, and may be preferred by community members.

<sup>(2)</sup> See Legislative History for complete details of Bill S-24's passage through both Houses of Parliament.

<sup>(3)</sup> See also *The Land Claim Dispute at Oka*, Background Paper BP-235E, prepared by Wendy Moss and Peter Niemczak in September 1990, and available from the Parliamentary Research Branch, Library of Parliament.

<sup>(4)</sup> A Department of Indian Affairs and Northern Development Fact Sheet on the Mohawks of Kanesatake (location, area, population) can be found at Appendix 1, or *via* the Department's website, at <a href="http://www.ainc-inac.gc.ca/qc/gui/kanesatake\_e.html">http://www.ainc-inac.gc.ca/qc/gui/kanesatake\_e.html</a>.

<sup>(5)</sup> See, for example, *Oka-Kanehsatake – Summer 1990: A Collective Shock*, Report of the then Commission des droits de la personne du Québec (CDPQ), April 1991, p. 61.

2

## A. 1717 to 1945: Pattern of Conflict Emerges

The Kanesatake Mohawk land claim has been described as "perhaps the most difficult Indian claim which the Canadian government inherited from pre-Confederation administrations." The unique circumstances of Kanesatake Mohawks with respect to their land base can be traced to the 1717 grant of the Seigneurie du Lac des Deux-Montagnes (the Seigneury) to the Sulpician Order by the French Crown. Conditions of the grant included the establishment of a mission within the Seigneury for the indigenous population in the region; the settlement, created in 1721, included Iroquois (Mohawks) among the Aboriginal inhabitants. The record shows frequent conflict between the Sulpicians and the Mohawks over ownership of Seigneury lands, beginning at least as early as 1763. The sale of parcels of those lands to private interests over Mohawk objections was a particular, ongoing source of frustration. Neither an 1841 Lower Canada statute confirming the Sulpicians' title to the land, nor a 1912 Privy Council decision ruling that the legislation had placed that title beyond question, put an end to the conflict.

#### B. 1945 to 1990: Federal Involvement Without Resolution

In 1945, the federal government sought to resolve the controversy by agreeing to purchase the remaining Sulpician lands and to assume the Sulpicians' outstanding obligations toward the Mohawks. The latter were not consulted about the agreement and did not consider it a final settlement of their claims. The lands involved in the 1945 transaction consisted of a series of blocks interspersed with privately held lands within Oka; subsequent purchases by the federal government in the 1960s and early 1980s contributed further to the patchwork of properties. The non-contiguous nature of Mohawk holdings presented both a practical obstacle to their serving as an *Indian Act* reserve, as well as practical problems relating to land use and management decisions by and policy coordination between the Mohawk and non-Aboriginal communities.

<sup>(6)</sup> Richard Daniel, *A History of Native Claims Processes in Canada*, 1867-1979, Research Branch, Department of Indian Affairs and Northern Development, 1980 (E98 C6 D35).

<sup>(7)</sup> In 1735, a second grant enlarged the original land base.

<sup>(8)</sup> Until 1949, the Privy Council was the final court of appeal for Canada.

<sup>(9)</sup> Corinthe et al. v. Seminary of St. Sulpice (1912), 5 D.L.R. 263.

<sup>(10)</sup> Nor did the federal intervention stop the transfer of disputed properties. For example, in 1947, Oka acquired part of the Seigneury's "Common lands" that dated back to the 18th century settlement.

#### LIBRARY OF PARLIAMENT BIBLIOTHÈQUE DU PARLEMENT

3

In 1975, the Mohawks of Kanesatake, Kahnawake and Akwesasne presented a joint comprehensive land claim, asserting Aboriginal title to lands that included the Seigneury. The claim was rejected on the bases that the Mohawks had not possessed the land continuously since time immemorial, and that any Aboriginal title had been extinguished. In 1977, the Mohawks of Kanesatake filed a specific land claim; it, too, was rejected in 1986 as not meeting specific claim criteria. Despite its contention that Kanesatake Mohawks had no proprietary rights outside of federally purchased lands held for their use and occupancy, the federal government committed itself to purchase additional lands in order to provide them a unified land base.

It is beyond the scope of this paper to detail the events of 1990.<sup>(13)</sup> It should be noted, however, that at the time the conflict escalated into armed confrontation, the government was attempting to negotiate an agreement to deal with future land assembly and management. Kanesatake Mohawk lands at the time consisted of 828.1 hectares (2,046 acres), which was

really 11 separate [non-contiguous] pieces of land . . . Furthermore, various public roads, which are not Indian property and have been the subject of official protests since the last century, criss-cross their territory and make it into 20 isolated pieces of land.

Within the limits of the municipality of Oka, the situation is even more disquieting: 27 isolated pieces of land, divided into 60 lots occupied by Indians, are located within the urban perimeter ... (14)

## C. 1990 to Present: Post-Crisis Developments

#### 1. Parliamentary Report

In its May 1991 report entitled *The Summer of 1990*, the House of Commons Standing Committee on Aboriginal Affairs (the Committee) noted that as a consequence of the historical events outlined above,

<sup>(11)</sup> Comprehensive land claims are based on the assertion of continuing Aboriginal rights and title that have not been dealt with by treaty or other legal means.

<sup>(12)</sup> Specific claims arise from alleged non-fulfilment of treaties or other legal obligations, or from the alleged improper administration of lands and other assets under the *Indian Act* or other formal agreements.

<sup>(13)</sup> The dispute involved land that was privately held. The Municipality of Oka wished to exercise its option to purchase the land in order to lease it to the local golf club. The lands were part of the "commons" and also provided access to a Mohawk cemetery in "the Pines."

<sup>(14)</sup> CDPQ, note 4, p. 62. A contemporary map can be consulted at Appendix 2.

#### LIBRARY OF PARLIAMENT BIBLIOTHÈQUE DU PARLEMENT

4

The status of Kanesatake with respect to land does not fit within the usual pattern of Indian reserve lands in Canada. The Kanesatake people are in an anomalous situation under Canadian law: members of the Kanesatake "Indian band" are "Indians" within the meaning of that term under the Indian Act [sic], have an Indian Act Band Council, live on federal Crown lands (since 1945) reserved for their use (within the meaning of s. 91(24) of the Constitution Act, 1867 [sic]) but do not live on lands clearly having status as an Indian Act reserve. This means there is no clear legislative regime applicable to provide for local control and administration of these lands. (15)

The Committee underscored the significance of the enduring turmoil dividing the Kanesatake Mohawk community on the issue of leadership selection, between those identifying with traditional Mohawk law and customs for whom only the Longhouse system of government has legitimacy, and those endorsing other processes. The report pointed out that "[p]rogress on the issue of Mohawk leadership is essential to progress on the issue of land rights," and that, "[i]n the meantime, the Kanesatake community remains in a state of legal and political uncertainty."<sup>(16)</sup>

#### 2. Governmental Interventions

In its October 1991 response to the Committee recommendation favouring a process, such as mediation, for dealing with land use conflicts between municipalities and Mohawk authorities, the federal government acknowledged long-standing problems over land use issues such as zoning. The response commented that a new agenda for negotiations on land-related matters had been ratified by Kanesatake in August 1991, (17) and that

In keeping with the objective of creating a unified land base and a reserve . . . the federal government acquired 106 acres . . . in the summer of 1990. The Department of Indian Affairs and Northern Development will negotiate the purchase of additional parcels of land (18)

<sup>(15)</sup> House of Commons Standing Committee on Aboriginal Affairs, *The Summer of 1990*, May 1991, p. 7.

<sup>(16)</sup> *Ibid.*, p. 11.

<sup>(17)</sup> The "Agenda and Process for the Negotiations with the Community of Kanesatake" was concluded in March 1991.

<sup>(18)</sup> Department of Indian Affairs and Northern Development, "Response to the Standing Committee's Recommendations," 4 October 1991.

5

Land acquisitions by the federal government in the immediate post-Oka period occurred without prior consultation with the Kanesatake community; a Canada-Kanesatake Memorandum of Understanding stipulating that subsequent land purchases would be made in consultation has been in effect since December 1994.<sup>(19)</sup> The surface area of Kanesatake is now 1108.8 hectares (2739.6 acres).

In June 1999, Canada and the Kanesatake Mohawks agreed to establish a Mohawk Development Corporation; under a two-year property management agreement, the corporation is responsible for the management, use and maintenance of the 177 properties acquired since 1990. This development was considered a significant precursor to the land governance agreement of 2000.

#### 3. The Agreement

Canada had never taken a position on the question of whether Kanesatake lands fell under subsection 91(24) of the *Constitution Act, 1867*, as "Lands reserved for the Indians," arguing instead that they came under federal jurisdiction as "public property" under subsection 91(1A) of the Constitution. As a result, Kanesatake, unlike other First Nations, has not had access to the land-related provisions of the *Indian Act*, in particular the Act's by-law powers. The uncertain status of Kanesatake lands was underscored in a 1998 decision of the Quebec Court of Appeal ruling that municipal zoning and construction by-laws applied to at least the Mohawk properties at issue which were not, in the Court's view, "public property." (21)

Canada and Kanesatake's decision, in the late 1990s, to negotiate a land governance accord that would address the singular state of affairs prevailing on Kanesatake lands culminated, in June 2000, in the *Agreement with Respect to Kanesatake Governance of the Interim Land Base* (the Agreement). The Agreement is of relatively narrow scope; it aims to give Kanesatake Mohawks a recognized land base and governance jurisdiction that approximate

<sup>(19)</sup> Post-Oka purchases include 235 hectares (581.27 acres) west of Oka; 74 properties largely surrounded by Kanesatake lands; 1.233 hectares (3.048 acres) in "the Pines," the land most directly connected with the crisis of 1990; and a nursing home property called La Maisonnée.

<sup>(20)</sup> Kanesatake Orihwa'shon: a Development Corporation.

<sup>(21)</sup> Oka (Municipalité) c. Simon, [1999] 2 Canadian Native Law Reporter 1. In 1999, the Supreme Court of Canada declined to hear an appeal of this decision.

<sup>(22)</sup> The broader ongoing negotiation process between Kanesatake and Canada, as currently structured, involves a number of separate "Tables": the Seigneury and Land Base Table, including the Territorial Land Base Working Group whose mandate has been partially fulfilled with the conclusion of the Agreement; the Social Development Table; the Economic Development Table; and the Peacekeeping and Justice Table.

6

those available to other First Nation communities. In addition to the lands in and around Oka discussed above, that land base includes the "Doncaster Reserve No. 17." This reserve of 7,897.2 hectares (19,513.7 acres) of uninhabited land in the Quebec Laurentians north of Montreal is shared with the Mohawks of Kahnawake, and was conferred on the two communities by the *Act of 1851*.<sup>(23)</sup>

More specifically, the Agreement:

- provides for the interim land base to be reserved as "Lands reserved for the Indians" under subsection 91(24) of the *Constitution Act*, 1867 (subsection 91(24) lands) but <u>not</u> as a "reserve" for purposes of the *Indian Act*, while Doncaster Reserve No. 17 remains a "reserve";
- requires adoption of a Land Governance Code, following which Kanesatake is authorized to adopt community laws and regulations on land use and other land-related matters;
- establishes a framework for the harmonization of Kanesatake and Municipality of Oka laws in relation to land use and land use standards; and
- defines the relationship between Kanesatake Mohawk Laws and (1) federal laws, (2) provincial laws of general application, and (3) municipal by-laws.

The Agreement specifies that it is not a treaty or land claim agreement under section 35 of the *Constitution Act*, 1982. (24)

Under the terms of the Agreement, ratification by Canada follows ratification by Kanesatake. The Kanesatake community ratified the Agreement on 14 October 2000. The completed process involved a secret ballot vote by participating members aged 18 or over, with requirements for approval being a simple majority, together with a Mohawk Council resolution signifying approval. In fact, fewer than half of more than 1,000 eligible voters took part in the ratification vote. The final tally of 239 votes in favour and 237 opposed, with ten spoiled ballots, testified to significant division over the Agreement within the Kanesatake Mohawk community.

Bill S-24 is intended to fulfil the Agreement's requirement that Canada proceed with ratification by enacting implementing federal legislation.

## **DESCRIPTION AND ANALYSIS**

<sup>(23)</sup> This Act authorized the Commissioner of Crown Lands to set aside and administer areas in Lower Canada, not to exceed 230,000 acres in total, for the use of Indian bands.

<sup>(24)</sup> Canada does not consider the Agreement to be a comprehensive self-government package under its 1995 policy that recognizes the inherent right of Aboriginal self-government. See *The Government of Canada's Approach to Implementation of the Inherent Right and the Negotiation of Aboriginal Self-Government*, Ottawa: Minister of Public Works and Government Services Canada, 1995. The document may be consulted online *via* the website of the Department of Indian Affairs and Northern Development, at <a href="http://www.ainc-inac.gc.ca/pr/pub/sg/plcy\_e.html">http://www.ainc-inac.gc.ca/pr/pub/sg/plcy\_e.html</a>.

Bill S-24 consists of 24 clauses and a Schedule, most of which correspond to provisions in the Agreement (Appendix 3); the latter are indicated below in parentheses alongside the relevant clause number. The following discussion focuses on selected substantive provisions, grouped according to subject matter and arranged for ease of comprehension, rather than in strict numerical sequence.

## A. Purpose

Clause 3(1) (section 4) asserts that the purpose of Bill S-24 is to implement the Agreement, in particular its central components relating to:

- the constitutional status of "certain" lands of the interim land base;
- the framework for the exercise of Mohawk jurisdiction over that land base; and
- harmonization principles for the use of neighbouring Mohawk and non-Mohawk lands in Oka.

Clause 3(2) (preamble statement 2, sections 5 and 7) states the bill's neutrality with respect to the existence or scope of any Aboriginal or treaty rights of Kanesatake Mohawks, by providing that the bill does not address such rights, and is intended neither to prejudice nor to recognize them. The terms of the provision differ from those of more familiar "non-derogation" clauses in previous federal laws. (25) They are intended to mirror the approach taken in the Agreement, which does not address Kanesatake's outstanding claims to Seigneury lands, while explicitly providing that it was concluded without prejudice to the parties' positions on those grievances, or to their resolution.

Clause 3(3)(a) (preamble statements 4-6) provides that Bill S-24 does not address the constitutional status of any lands <u>prior to</u> the bill's coming into force. In essence, this *caveat* signifies that: (1) the parties maintain their respective positions with regard to the past constitutional status of Kanesatake Mohawk Lands, i.e., the Mohawks assert that they have been subsection 91(24) lands, and Canada takes no position; and (2) the future treatment of those lands as such results from an Agreement between Canada and Kanesatake. In other words, Bill S-24 does not resolve the ambiguous status of Kanesatake lands for the past.

<sup>(25)</sup> Non-derogation clauses typically provide that legislation is not to be construed so as to abrogate or derogate from existing Aboriginal or treaty rights, or from the protection provided such rights, under section 35 of the *Constitution Act*, 1982; see, for example, the *Sechelt Indian Band Self-Government Act*, S.C. 1986, c. 27 [R.S.C. 1985, c. S-6.6] (s. 3).

#### B. Kanesatake Mohawk Lands

Under Bill S-24's definition clause 2(1) (section 3), the "Kanesatake Mohawk interim land base" (the interim land base) consists of lands described in the bill's Schedule (Schedule A). These are Doncaster Reserve No. 17, which is shared with Kahnawake; (26) pre-Oka holdings identified as Kanesatake Indian Lands No. 16 and Lands known as "Assenenson," "Chemin du Milieu" or "Centre Road"; and Lands described in Article 2.1.1 of the property management agreement of June 1999 referred to above. These are the 177 properties acquired by Canada for the Kanesatake Mohawks in the post-Oka period.

Clause 4 (section 12), one of Bill S-24's pivotal provisions, sets aside lands in the interim land base – other than Doncaster Reserve No. 17 – as subsection 91(24) lands, but not as a "reserve" under the *Indian Act*. The distinction signifies that the specified Kanesatake lands are not subject to the reserve provisions of that Act, but are to be managed under the terms of the Agreement and the implementing Bill S-24, instruments specific to the Kanesatake situation. Those provisions of the *Indian Act* not related to reserves continue to apply to Kanesatake Mohawks. Doncaster Reserve No. 17 is excluded from the "set aside" effected by clause 4 as it is already an *Indian Act* reserve and therefore covered by subsection 91(24).

It should be noted that, unlike the Schedule to Bill S-24, Schedule A of the Agreement (paragraph 1(e)) includes "lands which may be added . . . through the resolution of the [Seigneury] grievance, or as the result of any other means," provided both Canada and Kanesatake agree they are subsection 91(24) lands, and that Canada agrees to set them aside as such. The analogous provision of Bill S-24, clause 19(1), authorizes the Governor in Council to amend the bill's Schedule, by way of Order in Council, to include lands that Canada and Kanesatake agree should be added. Under this measure, future land acquisitions by Kanesatake need not automatically fall subject to the Agreement or the bill, leaving open the possibility that Kanesatake Mohawks may acquire lands that are not subsection 91(24) lands, or subject to the Kanesatake Mohawk laws discussed below under the "Governance" heading.

Under clause 3(3)(b) (section 8), existing jurisdiction over the creation and transfer of interests in lands within the interim land base is maintained. That is, subject to the eventual negotiation of other arrangements, the Department of Indian Affairs and Northern

<sup>(26)</sup> Doncaster Reserve No. 17 is discussed further under the heading "Conditions on Exercise of Jurisdiction."

9

Development (the Department) retains its current responsibility for matters such as the creation or transfer of land interests held by individual Kanesatake Mohawks. (27) Clause 20 (section 10) further stipulates that an existing right or interest in the interim land base continues under its terms and conditions. Thus, under Bill S-24, Kanesatake may not alter the terms of existing leases, expropriate or transfer individual interests in land.

#### C. Governance

#### 1. Kanesatake Mohawk Laws

Under clause 6 (no equivalent) in the Agreement, the powers and jurisdiction of Kanesatake Mohawks set out in Bill S-24 are to be exercised by the Mohawk Council of Kanesatake (the Council). The Council currently consists of chiefs who are elected by "custom," meaning that the process is not subject to the electoral provisions of the *Indian Act*. As previously mentioned, the community has long been divided over the method of selection of its leaders; this internal conflict, if left unresolved, may compromise the Council's ability to exercise its jurisdiction effectively. The federal government's position has been to deal with Kanesatake's elected officials; in its view, leadership disputes within the community must be settled internally or in the courts.

Clause 7(1) of Bill S-24 (section 21) implements a central provision of the Agreement with a non-exhaustive listing of the areas in which Kanesatake may make laws "in relation to the use and development" of the interim land base. Significantly, because that land base is not a "reserve," such laws will not be subject to the ministerial disallowance that applies to by-laws under the *Indian Act*. The 11 subject matters enumerated in clause 7(1) are, for the most part, similar to their equivalents in the broader general by-law making section (section 81) of the Act, (28) and include: health and quality of life; wildlife management; law and order; trespass; residency; construction and related aspects of local works and buildings; and zoning and regulation of traffic. Two additional areas not set out in section 81 of the Act are fire safety and protection, and waste management and public sanitation. The authority to control undesired

<sup>(27)</sup> Under section 20 of the *Indian Act*, the Minister of Indian Affairs issues "certificates of possession" as evidence of First Nation members' right to possess reserve land allotted to them by the community's council. Canada's administration of Kanesatake Mohawk lands has involved the issuance of analogous "Oka letters." That is, the Department's management of interests in those lands is akin to its management of interests in *Indian Act* reserves.

<sup>(28)</sup> Under sections 83 and 85.1 of the *Indian Act*, band councils governed by the Act are also authorized to make "money" and intoxicant by-laws respectively. Neither the Agreement nor Bill S-24 makes provision for Kanesatake Mohawk laws on these subject matters.

or harmful land uses is of particular importance in light of past attempts to locate garbage dumps on Kanesatake lands.

Under clause 7(2) (section 36), Kanesatake jurisdiction includes the authority to create summary conviction offences, and applicable sanctions, for violation of Kanesatake Mohawk laws. The sanctions must not exceed limits for like offences in subsection 787(1) of the *Criminal Code*, i.e., a \$2,000 fine and/or six months imprisonment. Clause 7(2) also authorizes "restorative justice" sanctions such as restitution or community service. Bill S-24 does not give Kanesatake jurisdiction over the criminal law, which remains under exclusive federal authority.

## 2. Relationship of Laws

Clauses 17(1) and (2) of Bill S-24 (sections 43 and 44) are intended to replicate, for Kanesatake, the situation that prevails on reserves regarding the application of provincial laws and municipal by-laws.

Under section 88 of the *Indian Act*, as interpreted by Canadian courts, provincial laws of general application that would not otherwise be applicable may in fact apply to Indians on reserve land, <sup>(29)</sup> subject to the terms of any treaty or federal legislation, and provided they are both consistent with the Act and with any instruments made under it, and do not address matters that are addressed in the Act.

Given that lands in the interim land base do not have reserve status and are not subject to section 88 of the Act, Bill S-24 introduces a parallel specific to Kanesatake. Under clause 17(1), neither provincial laws to which section 88 applies nor municipal by-laws apply if they are inconsistent with Bill S-24 or a Kanesatake law, or deal with any matter provided for by or under the bill. The extension of clause 17(1) to inconsistent municipal by-laws parallels the legal position on reserve land in that by-laws relating to land are generally inapplicable to reserves.

Addressing the relationship between other provincial laws to which section 88 does not apply – that may apply to Indians on reserve of their own force – and Kanesatake laws, clause 17(2) provides that the latter prevail in the event of any inconsistency or conflict. This result is consistent with the case law rendered under the *Indian Act*.

Clause 17(3) (section 45) specifies that federal legislation is paramount over inconsistent or conflicting Kanesatake laws.

<sup>(29)</sup> This mechanism is called "incorporation by reference."

11

#### 3. Conditions on Exercise of Jurisdiction

#### a. Land Governance Code

Clause 9(1) (section 20) stipulates that, prior to enacting any laws, Kanesatake must adopt a "land governance code" (the code) to govern the exercise of clause 7 jurisdiction. Under clause 9(2), the code must contain, at a minimum: processes for preparing and enacting laws and for assessing and approving proposed land uses and development; rules for ensuring the Council's accountability to the community, including conflict of interest rules; provision for rights of appeal or redress in relation to prescribed Council actions; and an amending procedure. Kanesatake adopted the requisite code, in addition to ratifying the Agreement, on 14 October 2000.

The clause 9(2) requirement that the code establish processes for dealing with proposed land uses is supplemented by an additional pre-condition set out at clause 10 (section 24). It provides that, <u>prior to</u> conducting any process that could lead to the authorization of proposed land uses with potentially adverse environmental impacts (such as commercial or industrial activity that would or could damage the environment, storage or transport of dangerous materials, and waste disposal), Kanesatake must adopt a plan defining general land use policies for the entire interim land base.<sup>(30)</sup> The desired effect of clauses 9(2) and 10 is the prevention of *ad hoc* decisions with respect to listed, possibly harmful, land use proposals. Neither clause explicitly requires that such proposals be consistent with the land use policy framework.

#### b. Doncaster Reserve No. 17

Bill S-24 takes account of the singular features of Doncaster Reserve No. 17 (the Reserve) by making special provision for the exercise of Kanesatake jurisdiction in the area. As previously mentioned, the Reserve was allotted jointly to Kanesatake and Kahnawake and, although the Reserve is scheduled as part of the interim land base, the Agreement (section 16) explicitly preserves its "reserve" status under the *Indian Act*. Given these circumstances, clause 8(1) (section 15) prohibits Kanesatake from making laws regarding the Reserve unless: (1) an agreement has been reached with Kahnawake (for example, to divide the Reserve and split jurisdiction in accordance with each community's respective part); and (2) Canada has agreed to implement the agreement. The latter requirement acknowledges that Canada's intervention

<sup>(30)</sup> Under clause 19(2) (section 24), revisions to the land use plan would be necessary to take account of any lands added to the bill's schedule.

would be necessary to divide interests in the Reserve. Departmental officials advise that an agreement between Kanesatake and Kahnawake within the meaning of clause 8 is not anticipated in the near future.<sup>(31)</sup>

#### c. Harmonization of Laws

Clause 2(1) defines "Kanesatake Mohawk neighbouring lands" (neighbouring lands) as lands located in the sectors of Schedule B of the Agreement, in the area known as the "Village of Oka" (Schedule C of the Agreement relating to harmonization defines these as "adjacent lands"). This description applies to 57 Mohawk properties that, while included in the interim land base as part of "Indian Lands No. 16," are interspersed with non-Mohawk properties. Neighbouring lands are in three sectors; Schedule B, referred to in clause 2(1), sets out a range of permitted uses, land use standards and dimensions for each sector that are consistent with those defined in Oka by-laws. For example, detached single-family dwellings are permitted in all three sectors, while commercial establishments and gas stations are permitted only in sector 3.

Clauses 12 and 13 of Bill S-24 (sections 29-32, Schedule C) implement a further key component of the Agreement. They prescribe rules specific to neighbouring lands that reflect both the intermingling of those lands with properties under the authority of the Municipality of Oka and the fact that Canada has no authority to impose obligations on Oka. (34)

Under clause 12, existing land use and land use standards on neighbouring lands are frozen until the adoption of Kanesatake laws in those areas; alterations to existing land uses or buildings that comply with Schedule B standards for the sector in question may, however, be undertaken beforehand. Clause 13(1) seeks to promote compatible development of neighbouring Mohawk and non-Mohawk properties by requiring Kanesatake to conclude a harmonization arrangement with the Municipality of Oka <u>before</u> enacting any law under which land use or land use standards for any sector of neighbouring lands would differ "significantly" from those established in Schedule B. Clause 13(2) prescribes general matters that such an arrangement

<sup>(31)</sup> Under clause 8(2), if any eventual Kanesatake law applicable to the Reserve parallels an *Indian Act* provision, the latter does not apply to Kanesatake Mohawks collectively or individually.

<sup>(32)</sup> The former Village of Oka and the former Parish of Oka were merged in 1999 and are now part of the Municipality of Oka.

<sup>(33)</sup> See section 29 of the Agreement.

<sup>(34)</sup> Under the constitutional division of powers, municipalities fall under provincial jurisdiction.

must minimally address – such as "reciprocal obligations" and a "dispute resolution process" – but does not define specific obligations or modalities for the parties. According to departmental documents, Kanesatake and Oka are currently negotiating a harmonization agreement.

Clauses 13(3) and (4) describe circumstances that release Kanesatake from harmonization commitments. Under the former, Kanesatake may enact laws relating to land use or land use standards for neighbouring lands if, (1) prior to entering into the arrangement and (2) without being legally obliged to do so under provincial legislation, Oka unilaterally amends its by-law(s) to authorize uses or standards in any sector that differ significantly from those set out in Schedule B.

Clause 13(4) similarly authorizes Kanesatake to legislate in relation to any Schedule B sector <u>despite</u> the terms of a harmonization arrangement should Oka, without Kanesatake's agreement, (1) unilaterally amend/repeal a municipal by-law in breach of its obligations and without being obliged under a provincial law, or (2) condone any use of Oka property that violates an Oka by-law on land use or land use standards <u>and</u> that "significantly prejudices" any interest of an occupant of neighbouring lands.

Bill S-24 does not address the effect on Kanesatake's obligations of a possible Oka by-law that is both required by provincial legislation and in breach of the harmonization arrangement.

#### 4. Environmental Protection

Generally speaking, federal environmental laws apply on reserve lands and analogous provincial laws do not. The same legal regime will apply on lands in the interim land base. Clause 11 (sections 25-26) addresses the circumstance of a possible absence of federal standards in a given area, by providing that any Kanesatake law or Council measure relating to that area must be the equivalent of or stricter than relevant provincial norms. The intention is to minimize disparities between environmental protection regimes applicable to neighbouring Mohawk and non-Mohawk properties in Oka. Clause 11(2) ensures that federal environmental assessment legislation applies to the interim land base.

14

#### 5. Law Enforcement

Clause 15(1) (section 41) empowers Kanesatake to prosecute offences committed under Kanesatake laws in any "court of competent jurisdiction." Competent courts include not only Quebec's provincial and superior courts, but also any court where justices of the peace, appointed by Kanesatake in accordance with clause 16, are authorized to enforce Kanesatake laws. Under clause 16 (sections 37-39), Kanesatake "may" appoint justices of the peace to ensure adequate enforcement of its laws, but only in accordance with a prior agreement with Canada that addresses matters related to the functioning of justice of the peace appointees such as qualifications, jurisdiction, independence, security, supervision, and relationship with the existing justice system. Because the administration of justice is a provincial responsibility, Quebec is a necessary participant in discussions on these issues. Departmental officials confirm that tripartite talks are under way.

#### D. Other

Clause 5 of Bill S-24 (section 19) states that the Mohawks of Kanesatake, defined in clause 2(1) as the "band" known by that name, have the [legal] capacity of a natural person and may acquire property, borrow, spend and invest, participate in legal proceedings, and so forth. The *Indian Act* contains no such provision, leaving the precise legal status and capacity of "Indian bands" governed by the Act somewhat uncertain, as occasional legal disputes on the issue illustrate. Explicit provisions similar to clause 5 are often included in contemporary legislation dealing with First Nation communities. (35)

Clause 14 (section 34) requires that all construction on the interim land base meet minimal standards, specifically those of the *National Building Code 1995*.

Clause 21 (section 18) relates to the application of the *Canada Lands Surveys Act* to plans of the interim land base. Subsection 29(3) of that Act provides that the Surveyor General confirms plans that he/she is satisfied have been properly conducted and that are satisfactory to the Minister of the department involved. Under clause 21, the plans must be satisfactory to the Council rather than to the Minister of Indian Affairs and Northern Development (Minister).

Under clauses 22 and 23 (no equivalents), the Minister and the Council must keep and make available for inspection copies of the Agreement, the property management agreement, and the agreement relating to Kanesatake justices of the peace, in the departmental library and

<sup>(35)</sup> See, for example, subsection 18(2) of the First Nations Land Management Act, S.C. 1999, c. 24.

the Council office, respectively. The Council is also required to keep a copy of the land governance code and any amendments to it.

#### **COMMENTARY**

Following its introduction on 27 March 2001, no public reaction to Bill S-24 was noted. The ratification and conclusion of the Agreement in October and December 2000, however, did elicit responses.

In October, the closeness of the ratification vote attested to disagreement within Kanesatake as to whether the Agreement was a positive development. Opponents reportedly described the ratification process as flawed, hasty and providing little opportunity for discussion on the merits, and expressed concern over the scope of the Council's powers under the Agreement. Following the official signing in December, some individuals and spokespersons for the Longhouse were said to question whether the Council and the Mohawk Development Corporation, on which Council members sit, would represent the community adequately on land-related matters addressed in the Agreement. Some reportedly claimed they would continue to mobilize against the Agreement.

According to press reports, Grand Chief James Gabriel, while acknowledging an active campaign against the deal, maintained that both the consultation process leading to the Agreement and the information to community members prior to the vote had been adequate.

As previously mentioned, the Department deals with Kanesatake's elected leaders, preferring not to intervene in internal leadership disputes. Departmental documents suggest that opposition in Kanesatake has been focused on process and leadership issues rather than on the Agreement. They outline the information and consultation process that occurred prior to ratification and note that, following the vote, the Council responded to criticism within the community by commissioning an independent legal review of both the ratification process and the vote. This review, in turn, judged the process to have been thorough, and the vote count to be accurate.

Departmental material points out that the Agreement responds, not only to concerns of Kanesatake Mohawks with respect to past land difficulties, but also to those of Oka and Quebec with respect to the legal status of and regime applicable to Kanesatake Mohawk Lands; and that the Municipality of Oka's support for the Agreement and active engagement in harmonization negotiations signals optimism and greater cooperation in the area. They

underscore the view that the Agreement is a key interim step in a longer-term process to deal with Kanesatake's outstanding land grievances and governance issues.

The positions outlined in preceding paragraphs were generally reflected in the testimony of witnesses appearing before the Standing Senate Committee on Aboriginal Affairs and the House of Commons Standing Committee on Aboriginal Affairs, Northern Development and Natural Resources during their consideration of Bill S-24. Witnesses testifying for the bill were the Minister of Indian Affairs and Northern Development Robert Nault; Grand Chief James Gabriel, accompanied by the senior Mohawk negotiator and legal counsel; and the Mayor of Oka Yvan Patry. Members of the Kanesatake community testifying against the bill were traditionalist Ellen Gabriel, Pearl Bonspille and Steve Bonspille, who maintained that the majority of the Kanesatake community shared their opposition to the Agreement and the Bill. Pierre Goyette, a non-Aboriginal resident of Oka, opposed the bill's application within the Village of Oka on the basis that it would create jurisdictional confusion.

The December 2000 signature of the Agreement was followed by reports that the Quebec Minister for Aboriginal Affairs was seeking clarification on the question of whether provincial or Kanesatake laws would apply on the interim land base. Departmental documents indicate that, to date, the Agreement has Quebec's general support. Quebec government officials did not request to appear before the Senate or House committees considering Bill S-24.

# Appendix 1

http://www.ainc-inac.gc.ca/qc/gui/kanesatake\_e.html



Indian and Northern Affairs Canada

Affaires indiennes et du Nord Canada

Canadä

Français	Contact Us	Help	Search	Canada Site
Home About INAC	Programs & Services	News Room	Publications & Research	Culture & History

What's New Aboriginal Supplier

original Supplier Inventory

Electronic Service Delivery

Federal Programs and Services for Registered Indians

Kids' Stop

Regional Offices

Site Map

Status - Most often asked questions



## The Mohawks of Kanesatake

#### **TERRITORY**

Settlement of Kanesatake and reserve of Doncaster

#### **FEDERALE RIDING**

Kanesatake: Argenteuil-Papineau

Doncaster: Laurentides

#### **PROVINCIAL RIDING**

Kanesatake: Deux-Montagnes

Doncaster: Bertrand

# **GEOGRAPHICAL LOCATION**

The settlement of Kanesatake is located on the north shore of the Ottawa River, 53 km west of Montreal. The reserve of Doncaster is located northwest of Lac des Îles, 14 km from Sainte-Agathe-des-Monts; it is uninhabited.

#### **AREA**

Kanesatake: 958,05 hectares Doncaster: 7 896,2 hectares

**POPULATION: 1,887** 

Men: 851 Women: 1,036

Within the territory: 1,285 Outside the territory: 602



#### PRINCIPAL LANGUAGES SPOKEN:

Mohawk, english

## **HISTORICAL OVERVIEW:**

In 1945, the federal government acquired the lands on which the Mohawks of Kanesatake live. New acquisitions are currently in progress in Oka in order to establish a new land base for the Kanesatake Mohawks. The territory on the above map does not include lands acquired by the federal government since 1990.

The Act of 1851 provided for the allocation of territory at Doncaster for the benefit of the bands of Kahnawake and Kanesatake.

#### **BAND COUNCIL:**

The band council consists of a grand chief and six chiefs elected in accordance with a specific electoral procedure.

THE LOCAL SECTION AND THE PARTY OF THE PARTY

#### Mailing adresse:

**Telephone:** (450) 479-8373

Mohawk Council of Kanesatake 681 Ste. Philomene KANESATAKE QC J0N 1E0

Facsimile: (450) 479-8249

E-mail:

council@netc.net

#### **ECONOMIC ACTIVITIES:**

Agricultur
Arts and handicrafts
Businesses and services

Jobs: 137

#### **BUSINESSES AND SERVICES:**

Ambulance service Arts and handicrafts Automobile repairs Cabinet making Camp ground Fishing equipment - sales and rental Forestry Gasoline General contractor

(\$10 to 1)

Clothing manufacturing Convenience stores

Office equipment Orchard Small engine repair

#### **EDUCATION**

#### Click here

#### **COMMUNITY SERVICES:**

#### Fire protection:

provided by the Municipality of Oka.

#### Police services:

provided by a band council police force.

#### Medical care:

health centre managed by the band council under an agreement with Health Canada.

#### Waste disposal:

provided by the Municipality of Oka.

#### Principal community facilities:

gymnasium, church, outdoor skating rink, lacrosse field, baseball field, community centre, community radio station, prevention centre, treatment centre, educational and cultural centre, resource centre, alternative school, community bus.

AND THE PARTY OF T

#### **INFRASTRUCTURE:**

#### Water supply:

household wells.

#### Sewers:

individual septic tanks.

#### Access:

Kanesatake can be reached by highways 344.

#### Road network:

1,220 metres of gravel road and 8,090 metres of paved and surfaced road.

#### Number of houses:

437

#### **Electricity:**

supplied by Hydro-Québec.

Halle .



Table of contents



Back to Top




Next

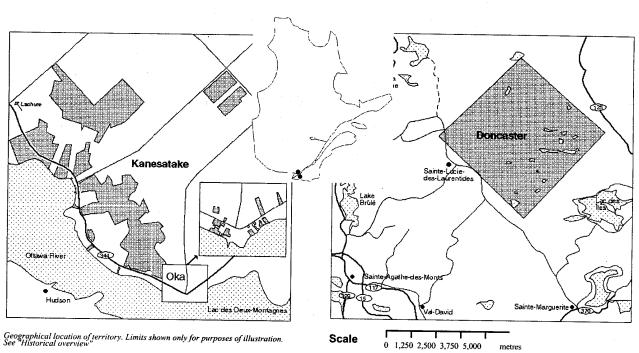
Last Updated: 2000-06-21


#### **Disclaimer and Important Notices**

What's New | Aboriginal Supplier Inventory | Electronic Service Delivery |
Federal Programs and Services for Registered Indians | Kids' Stop |
Regional Offices | Site Map | Status - Most Often Asked Questions



# KANESATAKE





## AGREEMENT

#### WITH RESPECT TO

#### KANESATAKE GOVERNANCE OF THE INTERIM LAND BASE

#### BETWEEN

The MOHAWKS OF KANESATAKE, as represented by the Mohawk Council of KANESATAKE, (hereinafter referred to as "Kanesatake")

#### AND

HER MAJESTY THE QUEEN IN RIGHT OF CANADA, as represented by the Minister of Indian Affairs and Northern Development, (hereinafter referred to as "Canada")

#### PREAMBLE

WHEREAS the Mohawks of Kanesatake are a community of the Mohawk Nation;

AND WHEREAS the Mohawks of Kanesatake have asserted that they have Aboriginal rights and title and treaty rights, protected by the Royal Proclamation of 1763, in and to the lands which make up the Seigneury of the Lake of Two Mountains, and the parties agree that this Agreement is without prejudice to that assertion;

AND WHEREAS the Mohawks of Kanesatake assert that it is one of their guiding principles to consider the consequences of actions for the next seven generations and beyond, and the Mohawks of Kanesatake intend to protect and preserve Kanesatake Mohawk Lands for the benefit of the next seven generations and beyond;

AND WHEREAS the Mohawks of Kanesatake have asserted their view that the Kanesatake Mohawk Lands have historically come within the meaning of section 91(24) of the Constitution Act, 1867;

AND WHEREAS Canada takes no position with respect to the constitutional status of the Kanesatake Mohawk Lands prior to implementation of this Agreement;

AND WHEREAS the parties wish to resolve the question of constitutional status of Kanesatake Mohawk Lands from this point forward, without prejudice to the position that either of them may wish to take as to the historical status of such lands;

AND WHEREAS the parties further wish to address certain matters in relation to the governance of lands described in Schedule "A" (hereinafter referred to as Kanesatake Mohawk Lands);

AND WHEREAS the parties further intend to ensure the establishment of a secure land base comprised of the interim land base and any new lands that may be added thereto, as described in Schedule "A":

AND WHEREAS, in that spirit, Canada agrees to recommend to Parliament that the Kanesatake Mohawk Lands be reserved as lands reserved for the Mohawks of Kanesatake within the meaning of section 91(24) of the Constitution Act, 1867, but not a "reserve" within the meaning of the Indian Act;

AND WHEREAS the parties agree that Kanesatake and the neighbouring Municipality of Oka should strive to pursue the future development of their respective adjacent lands in mutual harmony;

AND WHEREAS this Agreement has been negotiated as a first step in addressing the overall governance of Kanesatake Mohawk Lands;

AND WHEREAS the parties remain committed to resolving other important issues related to Kanesatake Mohawk Lands following the signing of this Agreement, and according to the priorities identified by the parties;

AND WHEREAS the parties view this Agreement as consistent with the Agenda and Process for Negotiations dated March 6, 1991 and the Memorandum of Understanding dated December 19, 1994, both of which have been agreed to by the parties;

#### NOW THEREFORE, the parties agree that:

 Canada will recommend to the Parliament of Canada Legislation to ratify and implement this Agreement.

#### SHORT TITLE

Canada will recommend that the short title of the Legislation be the "Kanesatake Interim Land Base Governance Act".

#### PART I: DEFINITIONS

- In this Agreement:
- "Agreement" means this agreement between Canada and Kanesatake;
- "Canada" means her Majesty the Queen in Right of Canada;
- "conflict" means an actual conflict in operation, or operational incompatibility between two laws, such that compliance with one law would necessarily result in a breach of the other;
- "jurisdiction" means the power to enact laws described in section 21 of this Agreement;
- "Kanesatake Mohawk Lands" means lands referred to in section 14 and Schedule "A" to this Agreement;
- "Kanesatake Mohawk Laws" means laws enacted in conformity with this Agreement, the Legislation and the Land Governance Code;
- "Land Governance Code" means a code, adopted in conformity with this Agreement, that sets out the principles and processes regarding the exercise by the Mohawk Council of Kanesatake of jurisdiction over Kanesatake Mohawk Lands;

"Legislation" means the Act of Parliament that will ratify and implement this Agreement;

"Kanesatake" or "Mohawks of Kanesatake" means the Mohawks of Kanesatake Indian Band;

"Minister" means the Minister of Indian Affairs and Northern Development;

"Mohawk Council of Kanesatake" means the Council of the Mohawks of Kanesatake.

#### PART II: PURPOSE

- The purpose of this Agreement is:
  - (a) to record the agreement of the parties for Canada to act on its intention to recommend to Parliament that the Kanesatake Mohawk Lands be reserved as lands reserved for the Mohawks of Kanesatake within the meaning of section 91(24) of the Constitution Act, 1867;
  - (b) to provide for the exercise of jurisdiction by Kanesatake over the use and regulation of Kanesatake Mohawk Lands for the benefit and use of the Mohawks of Kanesatake;
  - to establish the principles by which Kanesatake will strive to develop Kanesatake Mohawk Lands adjacent to lands within the neighbouring Municipality of Oka in mutual harmony with that Municipality;

#### PART III: GENERAL PROVISIONS

- This Agreement has been negotiated and concluded without prejudice to any positions the
  parties may take with respect to the Mohawks of Kanesatake's grievances related to the
  Seigneury of the Lake of Two Mountains, and without prejudice to a resolution of those
  grievances.
- This Agreement is without prejudice to ongoing or future negotiations between the parties in respect of any other subject matters.
- Nothing in this Agreement is intended to prejudice any Aboriginal or treaty rights of the Mohawks of Kanesatake. Nothing in this Agreement will be construed as an implicit or explicit recognition by Canada of such rights or any legal obligations or liability of Canada.
- This Agreement does not address or affect jurisdiction over the creation, recognition or transfer of interests in land.
- All Kanesatake Mohawk Lands will be subject to the laws enacted pursuant to this Agreement.

- Notwithstanding section 9, any existing interests in Kanesatake Mohawk Lands continue in accordance with their terms and conditions and will be administered as they were prior to this Agreement.
- This Agreement is not a treaty or a land claims agreement within the meaning of section 35 of the Constitution Act, 1982.

#### PART IV: TITLE TO AND PROTECTION OF KANESATAKE MOHAWK LANDS

- Canada agrees to recommend to Parliament that the Kanesatake Mohawk Lands be reserved
  as lands reserved for the Mohawks of Kanesatake within the meaning of section 91(24) of the
  Constitution Act, 1867 but not a "reserve" within the meaning of the Indian Act.
- Nothing in this Agreement is intended to affect the underlying title to Kanesatake Mohawk Lands.

#### PART V: DESCRIPTION OF LANDS

- Lands described as Kanesatake Mohawk Lands under this Agreement are set out in Schedule "A" to this Agreement.
- 15. For greater certainty, any exercise of jurisdiction or authority by the Mohawks of Kanesatake in respect of lands known as Doncaster Reserve No. 17, and described in Schedule "A" hereto, will be subject to an agreement between the parties for whom those lands were set aside, and an agreement with Canada to take any necessary steps to implement the agreement.
- Notwithstanding anything in this Agreement and the Legislation, lands known as Doncaster Reserve No. 17 will continue to be a "reserve" within the meaning of the *Indian Act*.
- Following the enactment of laws pursuant to this Agreement and conclusion of an agreement as
  contemplated in s. 15, the corresponding provisions of the *Indian Act*, if any, will cease to
  apply to lands known as Doneaster Reserve No. 17.
- 18. The Legislation will provide for the Mohawk Council of Kanesatake to exercise the appropriate powers, under s. 29(3) of the Canada Lands Surveys Act, to indicate to the Surveyor General, as and when necessary, their satisfaction with surveys and plans.

#### PART VI: LEGAL STATUS AND CAPACITY

- 19. For greater certainty, Kanesatake is a legal entity and has the status, capacity, rights, powers and privileges of a natural person, including the legal capacity:
  - (a) to acquire and hold property,
  - (b) to borrow,
  - (c) to contract,
  - (d) to expend and invest money,
  - to exercise rights and enforce performance of obligations, including by being a party to legal proceedings, and
  - to do such other things as are ancillary to the exercise of its status, capacity, rights, powers and privileges.

#### PART VII: LAND GOVERNANCE CODE

- 20. Kanesatake will not exercise jurisdiction as set out in section 21 prior to the adoption of a land governance code that will provide for good governance by the Mohawk Council of Kanesatake over Kanesatake Mohawk Landa, and will, among other things:
  - (a) provide for the development, enactment, and publication of laws;
  - establish processes for the review, assessment and approval of proposed uses of Kanesatake Mohawk Lands;
  - establish principles and rules to ensure the political accountability of the Mohawk Council of Kanesatake to its members, including conflict of interest rules;
  - establish principles and rules to ensure the financial accountability of the Mohawk Council of Kanesatake to its members;
  - (e) provide for rights of appeal and redress; and
  - (f) include a procedure to make amendments.

# PART VIII: JURISDICTION OVER THE USE AND REGULATION OF KANESATAKE MOHAWK LANDS

- 21. Subject to section 7, and consistent with the purpose of this Agreement, the parties agree that Kanesatake has jurisdiction over the use and regulation of Kanesatake Mohawk Lands, including such matters as:
  - (a) health and quality of life of residents;
  - (b) protection and management of wildlife and fish;
  - observance of law and order and prevention of disorderly conduct and nuisances;
  - (d) trespass;
  - (e) residency;
  - (f) fire safety and protection services;
  - (g) construction and maintenance of local works;
  - (h) construction and regulation of water supplies;
  - building construction, including inspections, alteration or renovation of premises;
  - (j) zoning
  - (k) waste disposal, management and sanitation;
  - traffic regulation.
- 22. For greater certainty, section 21 does not include jurisdiction over the creation, recognition or transfer of interests in land, which matters will be addressed in a subsequent agreement or in an amendment to this Agreement, negotiated according to the priorities identified by the parties.
- For greater certainty, jurisdiction over the use and regulation of Kanesatake Mohawk Lands includes the power to prohibit.
- 24. Prior to beginning a public process in relation to the proposed use of Kanesatake Mohawk Lands:
  - for any commercial or industrial use which results or which may result in environmental damage;
  - for storage or transportation of any dangerous or toxic materials; or
  - (c) for use as a waste disposal site,

Kanesatake will adopt a development plan determining the general policies on land use of Kanesatake Mohawk Lands for the different parts thereof.

25. In the event that federal laws in respect of environmental protection, which laws apply to Kanesatake Mohawk Lands and the Mohawks of Kanesatake, do not establish standards of environmental protection in respect of a matter, Kanesatake Mohawk Laws enacted pursuant to section 21, and executive actions, decisions or policies of the Mohawk Council of Kanesatake will be consistent with the standards of environmental protection that prevail in the region in respect of that matter.

- For greater certainty, nothing in section 25 precludes Kanesatake from exceeding the standards referred to in that section.
- Sections 25 and 26 are subject to any future agreements between the parties dealing with the exercise, by Kanesatake, of jurisdiction in respect of the environment.
- For greater certainty, this Agreement does not address, and the Legislation will not include jurisdiction in relation to subject matters referred to in section 91(27) of the Constitution Act, 1867, or in relation to labour relations or working conditions.

#### PART IX: FUTURE DEVELOPMENT

- 29. The existing land uses and constructions on Kanesatake Mohawk Lands in the former Village of Oka, which lands form part of Kanesatake Indian Lands No. 16, will remain unchanged until the adoption of Kanesatake Mohawk Laws with respect to the use and development of those lands.
- 30. Notwithstanding section 29, modifications or alterations may be made to the existing land uses or constructions on the lands referred to in section 29 consistent with the land uses or land use and building standards set out in Schedule "B" to this Agreement.
- 31. Prior to enacting, in respect of the lands referred to in section 29, any Kanesatake Mohawk Laws respecting land uses or land use and building standards to replace the uses or standards set out in Schedule "B", a mutually-acceptable arrangement on harmonization pertaining to the lands in question will be concluded with the Municipality of Oka, unless the content of the Kanesatake Mohawk Laws is comparable to the uses and standards set out in Schedule "B".
- The mutually-acceptable arrangement on harmonization referred to in s. 31 will be based on the principles set out in Schedule "C" to this Agreement.
- For greater certainty, section 31 will also apply to those parts of a development plan, as contemplated in section 24, that deal with the lands referred to in section 29.
- Any construction that takes place on Kanesatake Mohawk Lands will be subject to the building standards as set out in the National Building Code and in any subsequent amendments thereto.
- Kanesatake will seek to resolve any disagreements with the Municipality of Oka in relation to harmonization arrangements through a mutually agreeable dispute resolution process.

#### PART X: ENFORCEMENT AND ADJUDICATION

- 36. Kanesatake's jurisdiction as set out in section 21 includes the power to enforce, and to provide for sanctions for the violation of, Kanesatake Mohawk Laws enacted pursuant to this Agreement, provided that such sanctions, which may include orders, fines, imprisonment and restorative justice measures, will not be greater than the general limits established, from time to time, for summary conviction offences under the Criminal Code for which no specific penalties or punishments are provided.
- Subject to sections 38 and 39, Kanesatake may appoint persons to act as justices of the peace to interpret and adjudicate Kanesatake Mohawk Laws enacted pursuant to this Agreement.
- 38. The parties agree to negotiate an agreement that will make provision for the appointment and functioning of justices of the peace. The agreement will address, among other matters, the following:
  - (a) jurisdiction and qualifications of the justices of the peace;
  - (b) independence, impartiality and financial security of the justices of the peace;
  - supervision of the justices of the peace, including provisions to ensure that, once
    appointed, they may only be removed for misconduct or inability to perform their duties
    after review by an impartial body;
  - the right to appeal any decision of such justices of the peace to the court of competent jurisdiction; and
  - the relationship between the justices of the peace appointments and the existing justice system and institutions.
- Kanesatake will not appoint any justices of the peace until the parties have concluded an agreement as contemplated in section 38.
- The parties will make best efforts to conclude an agreement as contemplated in section 38
  within twelve months of signing this Agreement.
- Kanesatake will have the power to prosecute any offences committed under Kanesatake Mohawk Laws enacted pursuant to this Agreement through courts of competent jurisdiction.

#### PART XI: PROGRAMS AND SERVICES

 Nothing in this Agreement or the Legislation is intended to affect the delivery of ongoing programs and services to the Mohawks of Kanesatake.

#### PART XII: RELATIONSHIP OF LAWS

- 43. All municipal by-laws, and provincial laws of general application that do not apply of their own force to or in respect of the Mohawks of Kanesatake but have been incorporated by reference through federal legislation, do not apply to the extent that they are inconsistent or in conflict with the Agreement and the Legislation or with a law or order made thereunder or to the extent that they make provision for a matter that is provided for by the Legislation.
- 44. In the event of a conflict between a provision of a Kanesatake Mohawk Law and a provision of a provincial law of general application that may apply of its own force, the Kanesatake Mohawk Law will prevail to the extent of the conflict.
- 45. In the event of a conflict between a provision of a Kanesatake Mohawk Law and a provision of an applicable federal law, the federal law will prevail, but only to the extent of the conflict.

#### PART XIII: LEGISLATIVE PROCESS

- 46. Canada will consult Kanesatake during the drafting of the Legislation, by:
  - providing copies of the English and French versions of the legislative proposals to Kanesatake; and
  - (b) providing full opportunity and ensuring that Kanesatake has a reasonable period of time to present its views and comments on the drafts of such Legislation at meetings with Canada.
- Prior to introducing the Legislation into Parliament, Canada will consider any comments made by Kanesatake on the content of such draft Legislation as to whether it accurately reflects the Agreement.

#### PART XIV: PROOF OF LAWS

48. In any proceeding, a copy of a Kanesatake Mohawk Law certified as a true copy by a duly authorized officer of the Mohawks of Kanesatake is, without proof of the officer's signature or official character, evidence of its enactment on the date specified in the law.

#### PART XV: FUNDING

 Canada will provide funding towards the implementation of this Agreement in accordance with the terms and conditions approved by Treasury Board for this purpose.

#### PART XVI: RATIFICATION

- Initialling of this Agreement by the Negotiators for Kanesatake and for Canada signifies that they will diligently seek ratification.
- 51. Ratification by Canada will take place following ratification by Kanesatake.
- 52. In the case of Kanesatake, ratification of this Agreement will be by secret ballot vote in which all members 18 years of age and over will be entitled to vote. The Agreement will be considered approved by Kanesatake if at least a majority of participating voters vote to approve it and the Mohawk Council of Kanesatake issues a resolution signifying that such approval has been achieved.
- Kanesatake and Canada will also agree on such matters as notification, provision of information, community consultation and other ratification procedures.
- In the case of Canada, ratification of this Agreement will be by signature of the Minister and the enactment of Legislation by Parliament.

#### Schedule "A"

- For the purposes of this Agreement, Kanesatake Mohawk Lands include:
  - (a) Kanesatake Indian Lands no. 16;
  - (b) lands known as Doncaster Reserve no. 17, which lands were set aside for Kanesatake and Kahnawake;
  - (c) lands known as "Assenenson", "Chemin du Milieu" or "Centre Road";
  - (d) lands described in Article 2.1.1 of a Management Agreement entered into between Her Majesty the Queen in Right of Canada and Kanesatake Orihwa'Shon: A Development Corporation on June 30th, 1999, and any such other lands included by way of amendment to the said article; and
  - (e) lands which may be added to lands identified herein, before or after the coming into force of the Legislation, through the resolution of the Seigneury of the Lake of Two Mountains grievance, or as the result of any other means, and which both parties agree are lands within the meaning of s. 91(24) of the Constitution Act, 1867, and which Canada agrees to set aside and reserve as such, but not a "reserve" within the meaning of the Indian Act.

#### Schedule "B"

#### SECTION 1

The only uses permitted in the various sectors identified on the plan are as follows:

PERMITTED USES	SECTOR
Detached single family dwellings	1,2,3
Semi-detached single family dwellings or townhouses	1,2,3
Row single family dwellings from 4 to 8 units maximum	3
Duplexes	3
Bed and Breakfast (maximum 3 rooms)	1,2
Commercial establishments <sup>1</sup>	3
Gas stations	3
Accessory buildings <sup>2</sup>	all sectors

<sup>&</sup>lt;sup>1</sup>Commercial establishments will be permitted on the ground floor and the first floor of two-story buildings, or else only on the ground floor where the first floor is occupied by residential units. The following are permitted establishments: shops, restaurants, professional personal and financial services establishments, as well as cultural establishments.

<sup>&</sup>lt;sup>2</sup>These include either private garages, private pools, sheds, greenhouses or any other outbuildings that have a maximum surface area of 14 square meters and a maximum height of 3 meters. Accessory buildings are not permitted within the front setback. The total floor area of accessory buildings shall not exceed 10% of the surface area of the landsite.

## SECTION 2

# LAND USE STANDARDS

The following land use standards apply in the various sectors identified on the plan.

Sector 1	
Minimum surface area/Serviced lots and landsites/detached buildings	650 m²
Minimum width/Serviced lots and landsites/detached buildings	18 m
Minimum depth/Serviced lots and landsites/detached buildings	27 m
Minimum front setback/Serviced lots and landsites/detached buildings	6 m
Minimum side sethacks/Serviced lots and landsites/detached bulidings	2 m
Minimum rear setback/Serviced lots and landsites/detached buildings	9 m
Minimum surface area/Serviced lots and landsites/semi-detached	460 m <sup>2</sup>
Minimum width/Serviced lots and landsites/semi-detached	15 m
Minimum depth/Serviced lots and landsites/semi-detached	27 m
Minimum front setback/Serviced lots and landsites/semi-detached	6 m
Minimum side setbacks/Serviced lots and landsites/semi-detached	2 m
Minimum rear setback/Serviced lots and landsites/semi-detached	9 m

Sector 2	
Minimum surface area/ Service lots and landsites/detached buildings	375 m²
Minimum width/3ervice lots and landsites/detached buildings	12 m
Minimum depth/Service lots and landsites/detached buildings	15 m
Minimum front setback/Service lots and landsites/detached buildings	2 m
Minimum side setbacks/Service lots and landsites/detached buildings	2 m
Minimum rear setback/Service lots and landsites/detached buildings	6 m
Minimum surface area/Serviced lots and landsites/semi-detached	325 m²
Minimum width/Serviced lots and landsites/semi-detached	10 m
Minimum depth/Serviced lote and landsites/semi-detached	15 m
Minimum front setback/Serviced lots and landsites/semi-detached	2 m
Minimum side setbacks/ Serviced lots and landsites/semi-detached	2 m on one side
Minimum rear setback/Serviced lots and landsites/semi-detached	6 m

Sector 3  Detached single family dwellings, row single family dwellings and duplexes		
Minimum side setbacks	2 m	
Minimum rear aetback	6 m	
Commercial establishments		
Minimum front setback	1.5 m	
Minimum side setbacks	3 m	
Minimum rear setback	6 m	
Gas Stations		
Minimum front setback	12 m	
Minimum side setbacks	6 m	
Minimum rear setback	6 m	
Minimum width of serviced lots or landsites/Gas Stations	30 m	
Minimum surface area or serviced lots or landsites/Gas Stations	1850 m²	

# SECTION 3

# MINIMUM DIMENSIONS OF LOTS AND LANDSITES THAT ARE EITHER NOT SERVICED OR PARTIALLY SERVICED (AQUEDUC OR SEWERS) IN ALL SECTORS.

Lots and landsites totally or partially located within 100 meters from a watercourse		
Non-serviced Partially serviced		
Minimum surface area	4 000 m²	2 000 m <sup>2</sup>
Minimum width	50 m	30 m
Minimum denth	75 m	75 m

Other lots and land sites		
	Non-serviced	Partially serviced
Minimum surface area	2 500 m²	1 500 m²
Minimum width	38 m	25 m
Minimum depth	60 m	50 m

# SECTION 4 / Special provision

There can be no more than one main building per landsite.

#### Schedule "C"

# Principles Governing Negotiation of Harmonization Arrangements with the Municipality of Oka

- In this Agreement, "adjacent lands" means, in respect of Kanesatake, the Kanesatake Mohawk Lands in the former Village of Oka and, in respect of the Municipality of Oka (hereinafter referred to as, "the Municipality"), lands adjacent to such lands.
- Kanesatake and the Municipality should pursue the future development of their respective
  adjacent lands in mutual harmony and with respect for one another's laws. To that end, they
  should negotiate arrangements to ensure the harmonization of laws or by-laws governing such
  lands.
- Harmonization arrangements should establish a dispute resolution process, including arbitration, if necessary, to resolve disagreements between the parties.
- Any commitments by Kanesatake to harmonize Kanesatake Mohawk Laws with the laws of the Municipality in relation to Kanesatake adjacent lands will require reciprocal commitments by the Municipality.
- Kanesatake will be released from a commitment to harmonize Kanesatake Mohawk Laws with the laws of the Municipality in relation to Kanesatake adjacent lands in the event that the Municipality:
  - enacts a by-law amending a planning by-law in breach of its commitments to harmonize with Kanesatake Mohawk Laws, unless the Municipality has a legal obligation under Quebec law to enact such a by-law, or
  - (b) permits any uses, activities or construction in contravention of its own planning by-laws, which uses, activities or construction significantly prejudice the interests of an occupant of Kanesatake adjacent lands.
- A harmonization arrangement may determine the level of compatibility required for various laws or by-laws of Kanesatake or the Municipality in relation to their respective adjacent lands.